





ID card - TIPI project & « Bison Futé » Service

- Project Name_ TIPI
- End user service name « Bison Futé »
- Project owner French Ministry of Transportation
- Geographical area France
- Dates Born in 2006 and currently in deployment

Goals:

- · Collecting automatically and from road information centers, authorities, car drivers, ...
- · Qualifyingtraffic and road events (accidents, traffic jams, road works, weather events, ...)
- Dispatching automatically and by subscription
- About 80 users that edit events datas
- Between 2000 and 6000 messages at one time to relay
- More than 2000 professional users and subscribers







© 2010 Capgemini. All rights reserved.



Data suppliers and users

Collect

Qualify

Publish

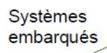














dynamiques







Bison Futé

Autres SI



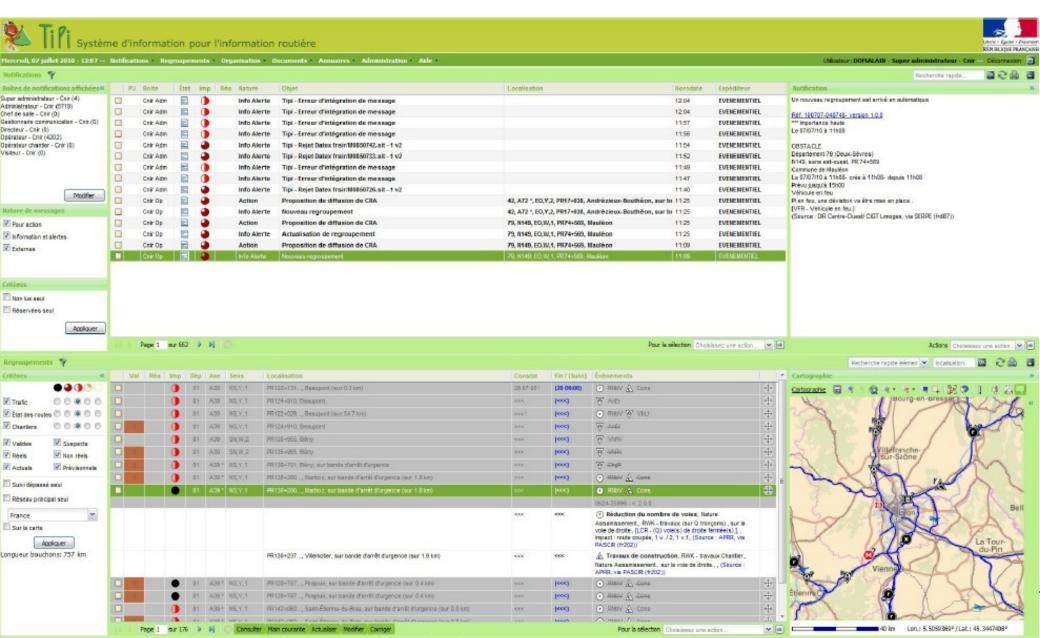


FOSS4G – TIPI Project presentation
GIS Center of Excellence

Tipi



What does it look like?





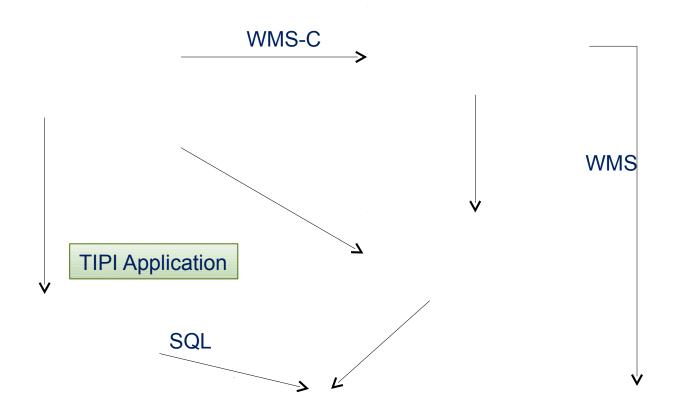
Technical architecture

WEB Client

Management tools ion controllers controllers management

ations, Geocoding



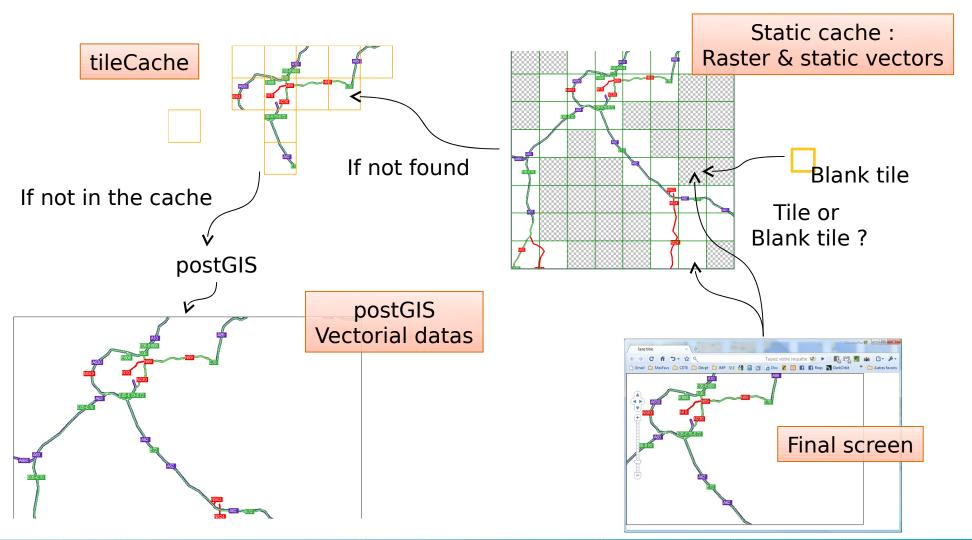








Cache mecanism









What has been committed in FOSS?

OpenLayers

Vectorial symbol dictionary (SVG)























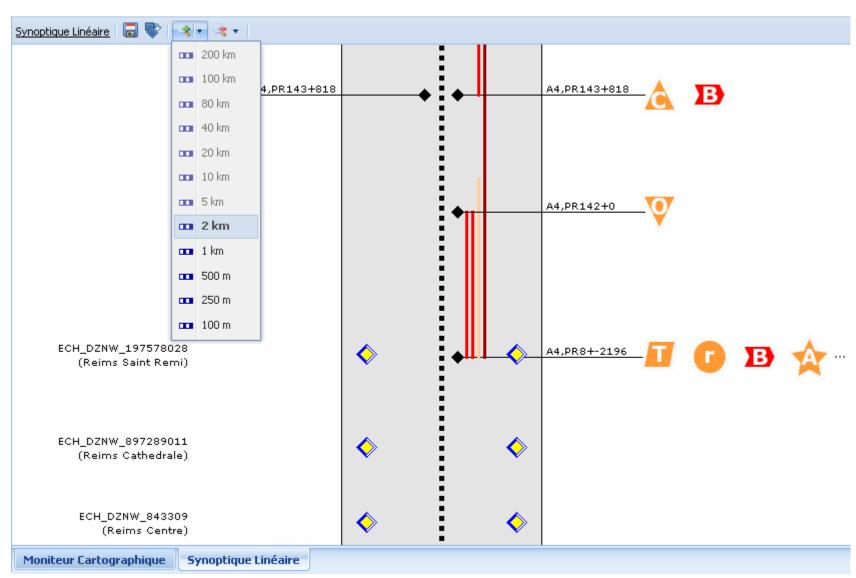








Focus on linear synoptic









Expected evolutions

- GeoEXT integration
- Clustering PostGIS
- Itinerary calculation
- Collaborative edition of Datas



