

License and Permission-based access to OGC Web Services with 52°North

Jan Drewnak/Bastian Schäffer 52North.org



52N Security Community

http://www.52north.org/security

- Topics
 - Access Control for Services in SDI



Alice is allowed to access all layers except <points of interest>

License Management



Alice must agree to the terms of use before she can access the WMS

- Client Software



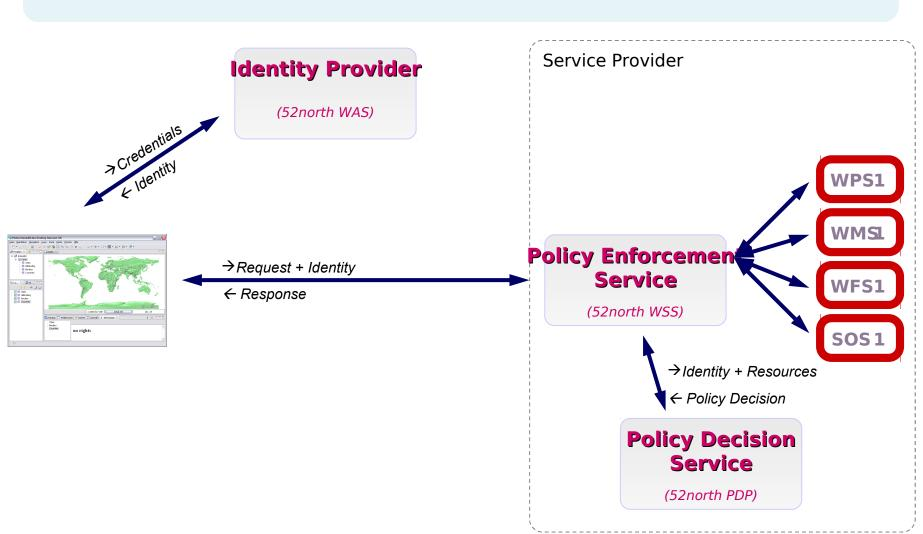
Alice wants to access the protected service with her favorite map client software as usual



Security Architecture

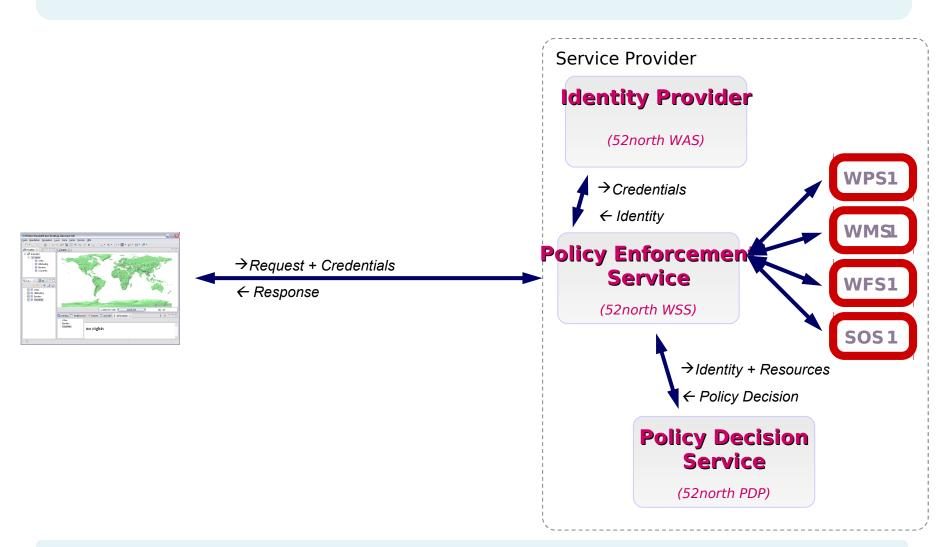


Basic Architecture





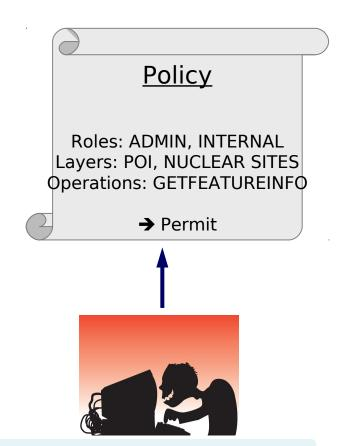
Basic Architecture





How to get access

- ...by policies established by some admin user
- Policy describes permissions and denials
- Policy refers to dedicated
 - Subject: users, roles, IP addresses, ...
 - Resources: layers, areas,...
 - Actions: GetMap,GetFeature,GetCapabilities,...













How to get access

- ...by licenses as a result of accepting certain terms of use (online!)
- A particular license includes
 - policy
 - licensor (issuer)
 - Signature
 - licensee
 - terms of use: acadamic, private, ...
 - duration
 - price model: once, per-use
- Advantages of online-licensing
 - speed
 - cost
 - transparency
 - expand business

License

Roles: ADMIN, INTERNAL Layers: POI, NUCLEAR SITES Operations: GETFEATUREINFO

→Permit

Issued by: The Corp ©

Signature

Licensed to: Jan

TOU: "Private use only!..."

Price: 1c per request



License vs. License Model

License

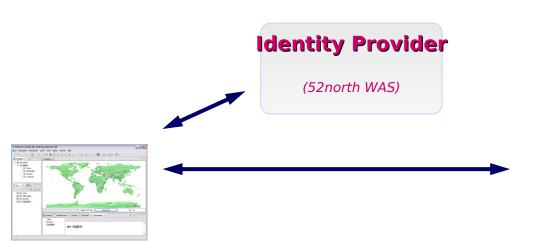
- concrete instance
- licensee, policy, price, period of validity

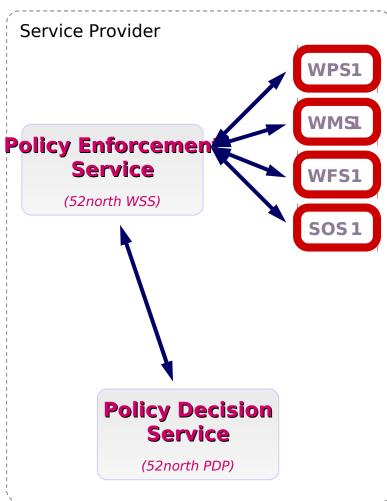
License Model

- no concrete licensee
- defines parameters and value ranges
- defines price models that may depend on the parameters

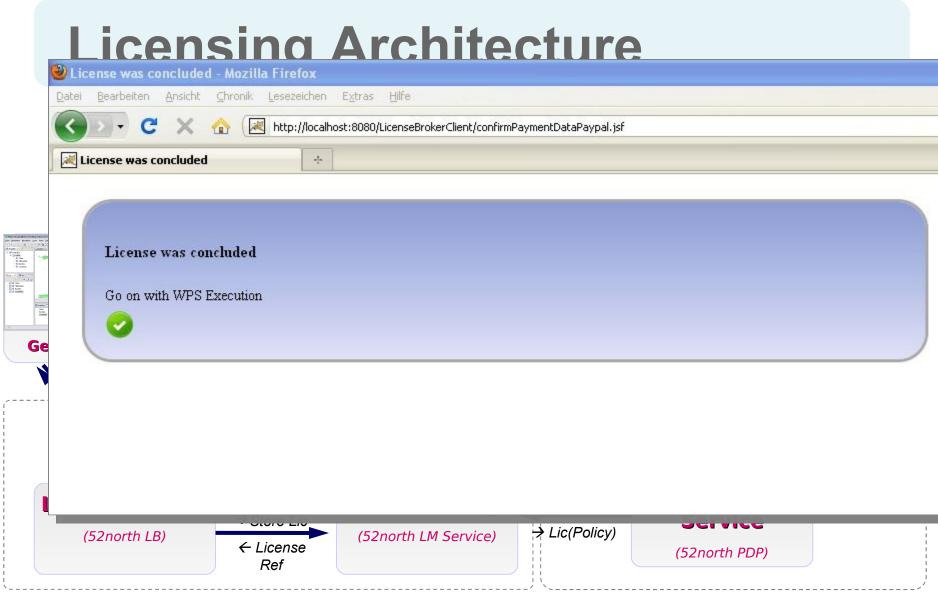


Pre-Licensing Architecture



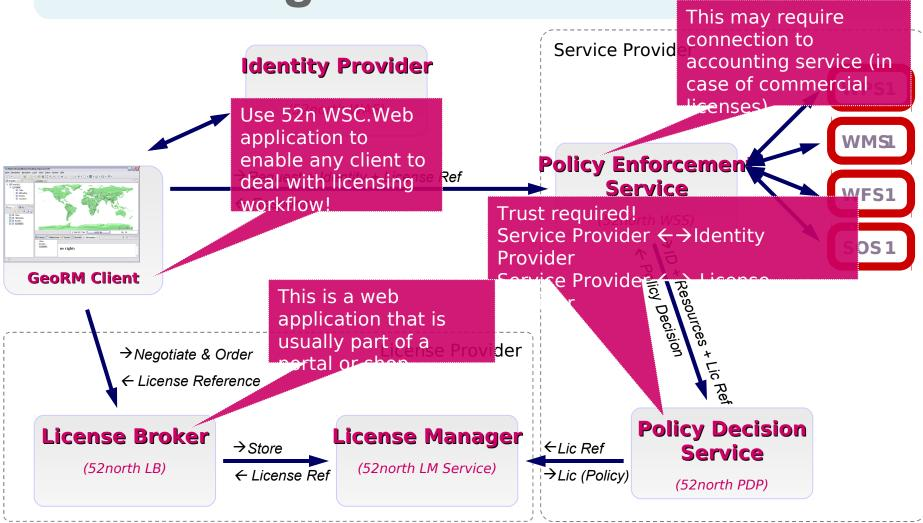








Licensing Architecture





Summary

- Dynamic Access Control
- Advantages of online-licensing
 - speed
 - cost
 - transparency
 - expand business



Current State

- 52N completely implements the licensing workflow
- License Broker currently limited to static license models (no parameterization)
- In accordance with OGC GeoRM Reference Model
- → 52N allows to implement policy & license-based access to
 - WMS (layers, area, operations)
 - WFS (feature types, features, attributes, area, operations)
 - WPS (processes and operations)
 - SOS (observations, POI, ... plus operarations)



Enjoy FOSS4G!

Dipl.-Geoinf.

Jan Drewnak

52°North GmbH Muenster Germany

drewnak@52north. org www.52north.org Dipl.-Geoinf.
Bastian Schäffer

52°North GmbH Muenster Germany

schaeffer@52north.
org
www.52north.org